Name of Utility: Confluence Rivers Utility Operating Company, LLC

Service Area: Missouri Service Areas

Rules Governing Rendering of Sewer Service

INDEX

Sheet No.

1	. Index
2	. Preface
3	. Maps of Service Areas
	. Legal Descriptions of Service Areas
118	. Schedule of Rates
132	. Schedule of Service Charges
135	. Service Rules and Regulation

Sheet	Rule	Rule
<u>Number</u>	<u>Number</u>	<u>Subject</u>
135	1	Definitions
143	2	General Matters
144	3	Limited Authority of Company Employees
145	4	Applications for Sewer Service
147	5	Inside Piping and Customer Service Sewer
153	5A	Pressure Collecting Sewers
158	6	Improper Waste or Excessive Use
163	7	Discontinuance of Service
169	8	Termination of Service
170	9	Interruptions in Service
171	10	Bills for Service
177	11	Extension of Collecting Sewers
* 11		

* Indicates new rate or text

+ Indicates change

DATE OF ISSUE: November 10, 2023

Month Day Year

DATE EFFECTIVE:

December 1, 2023

December 10, 2023

Month Day Year

FILED - Missouri Public Service Commission - 12/01/2023 - WR-2023-0006 - JS-2024-0066

ISSUED BY _

CANCELLED - Missouri Public Service Commission - 01/29/2024 - WA-2023-0450 - JS-2024-0099

Josiah Cox - President
Name of Officer Title

4th Revised

Name of Utility: Confluence Rivers Utility Operating Company, LLC

Service Area: Missouri Service Areas

Rules Governing Rendering of Sewer Service

INDEX OF SERVICE AREA MAPS (Continued)

Sheet No.	Description
30	Map of Service Area – Wil-Mar Estates
31	Map of Service Area – Fox Run
32	Map of Service Area – Country Hills
33	Map of Service Area – Private Gardens / Prairie Field
34	Map of Service Area – Hillcrest Manor Subdivision
35	Map of Service Area – Chelsea Rose
36	Map of Service Area – Cimarron Bay
37	Map of Service Area – Cedar Glen
38	Map of Service Area – Eagle Woods / State Route KK
39	Map of Service Area – Port Perry
40	Map of Service Area – Villages of Whiteman
41	Map of Service Area – Hunter's Ridge
42	Map of Service Area – South Walnut Hills
43	Map of Service Area – Terre du Lac
44	Map of Service Area – Deer Run Estates
45	Map of Service Area – Glenmeadows
46	Map of Service Area – Oasis MHP
47	Map of Service Area – Stone Ridge Meadows
48	Map of Service Area – Four Season Mobile Home Park
49	Map of Service Area – Lost Valley
50	Map of Service Area – Quail Run
51	Map of Service Area – Village of Luray
52	Map of Service Area –Brussels Valley Estates
53	Map of Service Area – Johnson Bay
54	Map of Service Area – Mapaville Meadows
55	Map of Service Area – Country Life Acres
56	Map of Service Area –North Oak
*57	Map of Service Area – Lake Sherwood

Indicates new rate or text

+ Indicates change

DATE OF ISSUE: May 30, 2024

Month Day Year

DATE EFFECTIVE:

June 30, 2024 Month Day Year FILED - Missouri Public Service Commission - 06/30/2024 - WA-2024-0048 - JS-2024-0162

ISSUED BY Josiah Cox - President
Name of Officer Title

CANCELLED - Missouri Public Service Commission - 06/30/2024 - WA-2024-0048 - JS-2024-0162

Sheet No. 4

3rd Revised

Name of Utility: Confluence Rivers Utility Operating Company, LLC

Service Area: Missouri Service Areas

Rules Governing Rendering of Sewer Service

INDEX OF SERVICE AREA MAPS (Continued)

Sheet No.	<u>Description</u>
30	Map of Service Area – Wil-Mar Estates
31	Map of Service Area – Fox Run
32	Map of Service Area – Country Hills
33	Map of Service Area – Private Gardens / Prairie Field
34	Map of Service Area – Hillcrest Manor Subdivision
35	Map of Service Area – Chelsea Rose
36	Map of Service Area – Cimarron Bay
37	Map of Service Area – Cedar Glen
38	Map of Service Area – Eagle Woods / State Route KK
39	Map of Service Area – Port Perry
40	Map of Service Area – Villages of Whiteman
41	Map of Service Area – Hunter's Ridge
42	Map of Service Area – South Walnut Hills
43	Map of Service Area – Terre du Lac
44	Map of Service Area – Deer Run Estates
45	Map of Service Area – Glenmeadows
46	Map of Service Area – Oasis MHP
47	Map of Service Area – Stone Ridge Meadows
48	Map of Service Area – Four Season Mobile Home Park
49	Map of Service Area – Lost Valley
50	Map of Service Area – Quail Run
51	Map of Service Area – Village of Luray
52	Map of Service Area –Brussels Valley Estates
53	Map of Service Area – Johnson Bay
54	Map of Service Area – Mapaville Meadows
55	Map of Service Area – Country Life Acres
*56	Map of Service Area –North Oak

Indicates new rate or text

DATE OF ISSUE: February 28, 2024 Month Day

DATE EFFECTIVE:

March 29, 2024

ISSUED BY Josiah Cox - President Name of Officer Title

Indicates change

CANCELLED - Missouri Public Service Commission - 03/29/2024 - SM-2024-0130 - JS-2024-0117

Name of Utility: Confluence Rivers Utility Operating Company, LLC

Description

Service Area: Missouri Service Areas

Rules Governing Rendering of	•
Sewer Service	

INDEX OF SERVICE AREA MAPS (Continued)

30	Map of Service Area – Wil-Mar Estates
31	Map of Service Area – Fox Run
32	Map of Service Area – Country Hills
33	Map of Service Area – Private Gardens / Prairie Field
34	Map of Service Area – Hillcrest Manor Subdivision
35	Map of Service Area – Chelsea Rose
36	Map of Service Area – Cimarron Bay
37	Map of Service Area – Cedar Glen
38	Map of Service Area – Eagle Woods / State Route KK
39	Map of Service Area – Port Perry
40	Map of Service Area – Villages of Whiteman
41	Map of Service Area – Hunter's Ridge
42	Map of Service Area – South Walnut Hills
43	Map of Service Area – Terre du Lac
44	Map of Service Area – Deer Run Estates
45	Map of Service Area – Glenmeadows
46	Map of Service Area – Oasis MHP
47	Map of Service Area – Stone Ridge Meadows
48	Map of Service Area – Four Season Mobile Home Park
49	Map of Service Area – Lost Valley
50	Map of Service Area – Quail Run
51	Map of Service Area –Village of Luray
52	Map of Service Area –Brussels Valley Estates
53	Map of Service Area – Johnson Bay
54	Map of Service Area – Mapaville Meadows
*55	Map of Service Area –Country Life Acres

	*	Indicates	new	rate	or	text	
--	---	-----------	-----	------	----	------	--

Indicates change

DATE OF ISSUE: January 29, 2024 Day Month Year

DATE EFFECTIVE:

February 28, 2024 Month Day Year

ISSUED BY Josiah Cox - President

CANCELLED - Missouri Public Service Commission - 02/28/2024 - SA-2024-0129 - JS-2024-0106

Description

Name of Utility: Confluence Rivers Utility Operating Company, LLC

Service Area: Missouri Service Areas

Sheet No.

Rules Governing Rendering of Sewer Service

INDEX OF SERVICE AREA MAPS (Continued)

<u> </u>	2 15 111 p 11 5 11
30	Map of Service Area – Wil-Mar Estates
31	Map of Service Area – Fox Run
32	Map of Service Area – Country Hills
33	Map of Service Area – Private Gardens / Prairie Field
34	Map of Service Area – Hillcrest Manor Subdivision
35	Map of Service Area – Chelsea Rose
36	Map of Service Area – Cimarron Bay
37	Map of Service Area – Cedar Glen
38	Map of Service Area – Eagle Woods / State Route KK
39	Map of Service Area – Port Perry
40	Map of Service Area – Villages of Whiteman
41	Map of Service Area – Hunter's Ridge
42	Map of Service Area – South Walnut Hills
43	Map of Service Area – Terre du Lac
44	Map of Service Area – Deer Run Estates
45	Map of Service Area – Glenmeadows
46	Map of Service Area – Oasis MHP
47	Map of Service Area – Stone Ridge Meadows
48	Map of Service Area – Four Season Mobile Home Park
49	Map of Service Area – Lost Valley
50	Map of Service Area – Quail Run
51	Map of Service Area –Village of Luray
*52	Map of Service Area –Brussels Valley Estates
*53	Map of Service Area – Johnson Bay
*54	Map of Service Area – Mapaville Meadows

- Indicates new rate or text
- Indicates change

DATE OF ISSUE: <u>January 5</u>, <u>2024</u> <u>Month</u> Day Year DATE EFFECTIVE:

January 29, 2024 February 4, 2024 Month Day Year

ISSUED BY Josiah Cox - President
Name of Officer Title

P.S.C. MO No. 31 1st Revised Sheet No. 4

Cancelling P.S.C. MO No. 31 Original Sheet No. 4

Name of Utility: Confluence Rivers Utility Operating Company, LLC

Description

Service Area: Missouri Service Areas

Sheet No.

Rules Governing Rendering of Sewer Service

INDEX OF SERVICE AREA MAPS (Continued)

Bilect 1 to.	<u>Bescription</u>
30	Map of Service Area – Wil-Mar Estates
31	Map of Service Area – Fox Run
32	Map of Service Area – Country Hills
33	Map of Service Area – Private Gardens / Prairie Field
34	Map of Service Area – Hillcrest Manor Subdivision
35	Map of Service Area – Chelsea Rose
36	Map of Service Area – Cimarron Bay
37	Map of Service Area – Cedar Glen
38	Map of Service Area – Eagle Woods / State Route KK
39	Map of Service Area – Port Perry
40	Map of Service Area – Villages of Whiteman
41	Map of Service Area – Hunter's Ridge
42	Map of Service Area – South Walnut Hills
43	Map of Service Area – Terre du Lac
44	Map of Service Area – Deer Run Estates
45	Map of Service Area – Glenmeadows
46	Map of Service Area – Oasis MHP
47	Map of Service Area – Stone Ridge Meadows
48	Map of Service Area – Four Season Mobile Home Park
49	Map of Service Area – Lost Valley
50	Map of Service Area – Quail Run
*51	Map of Service Area –Village of Luray

DATE OF ISSUE: December 4, 2023

Month Day Year

DATE EFFECTIVE:

January 3, 2024 Month Day Yea December 28, 2023 FILED - Missouri Public Service Commission - 12/28/2023 - SA-2023-0437 - JS-2024-0088

ISSUED BY Jos

Josiah Cox - President
Name of Officer Title

^{*} Indicates new rate or text

⁺ Indicates change

Name of Utility: Confluence Rivers Utility Operating Company, LLC

Service Area: Missouri Service Areas

Rules Governing Rendering of Sewer Service

INDEX OF SERVICE AREA MAPS (Continued)

Sheet No.	Description
30	Map of Service Area – Wil-Mar Estates
31	Map of Service Area – Fox Run
32	Map of Service Area – Country Hills
33	Map of Service Area – Private Gardens / Prairie Field
34	Map of Service Area – Hillcrest Manor Subdivision
35	Map of Service Area – Chelsea Rose
36	Map of Service Area – Cimarron Bay
37	Map of Service Area – Cedar Glen
38	Map of Service Area – Eagle Woods / State Route KK
39	Map of Service Area – Port Perry
40	Map of Service Area – Villages of Whiteman
41	Map of Service Area – Hunter's Ridge
42	Map of Service Area – South Walnut Hills
43	Map of Service Area – Terre du Lac
44	Map of Service Area – Deer Run Estates
45	Map of Service Area – Glenmeadows
46	Map of Service Area – Oasis MHP
47	Map of Service Area – Stone Ridge Meadows
48	Map of Service Area – Four Season Mobile Home Park
49	Map of Service Area – Lost Valley
50	Map of Service Area – Quail Run

DATE OF ISSUE: November 10, 2023

Month Day Year

DATE EFFECTIVE:

December 1, 2023

December 10, 2023

Month Day Year

FILED - Missouri Public Service Commission - 12/01/2023 - WR-2023-0006 - JS-2024-0066

ISSUED BY _

Josiah Cox - President
Name of Officer Title

^{*} Indicates new rate or text

⁺ Indicates change

Name of Utility: Confluence Rivers Utility Operating Company, LLC

Service Area: Missouri Service Areas

Rules Governing Rendering of Sewer Service Reserved for Future Use Indicates new rate or text

DATE OF ISSUE: November 10, 2023

Indicates change

Month Day Year DATE EFFECTIVE:

December 10, 2023 Month Day

ISSUED BY _

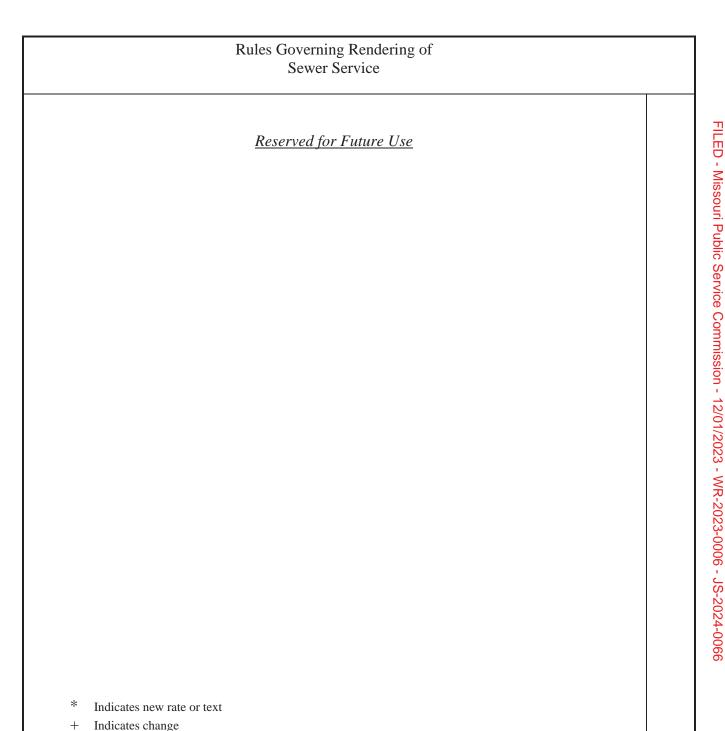
Josiah Cox - President Name of Officer Title 1630 Des Peres Road, Suite 140, St. Louis, MO 63131 Mailing Address

December 1, 2023

FILED - Missouri Public Service Commission - 12/01/2023 - WR-2023-0006 - JS-2024-0066

Name of Utility: Confluence Rivers Utility Operating Company, LLC

Service Area: Missouri Service Areas



DATE OF ISSUE: November 10, 2023

Month Day Year DATE EFFECTIVE:

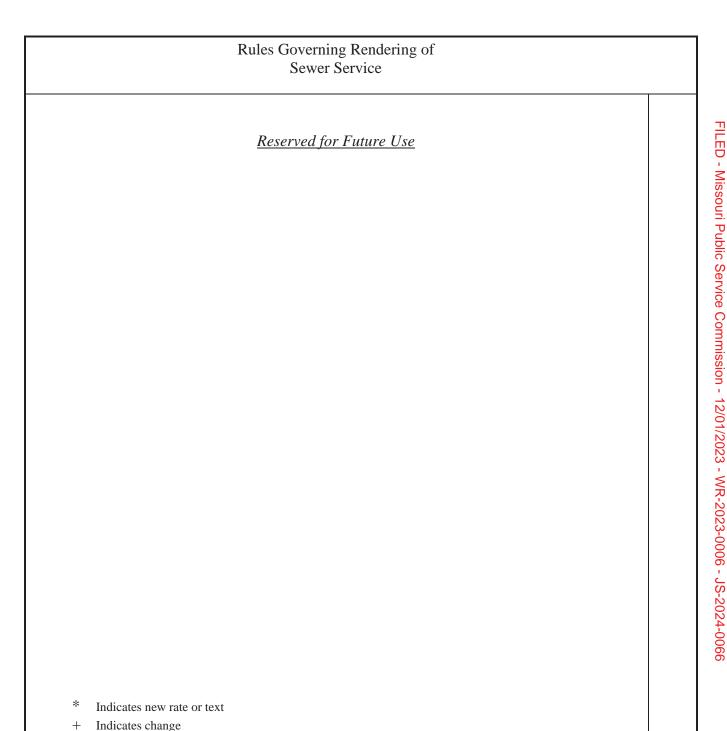
December 1, 2023 December 10, 2023 Month Day

ISSUED BY _

Josiah Cox - President Name of Officer Title

Name of Utility: Confluence Rivers Utility Operating Company, LLC

Service Area: Missouri Service Areas



DATE OF ISSUE: November 10, 2023

Month Day Year

DATE EFFECTIVE:

December 1, 2023

December 10, 2023

Month Day Year

ISSUED BY Josiah Cox - President
Name of Officer Title

Rules Governing Rendering of Sewer Service

Reserved for Future Use

- Indicates new rate or text
- Indicates change

DATE OF ISSUE: November 10, 2023

Month Day Year DATE EFFECTIVE:

December 1, 2023 December 10, 2023 Month Day

ISSUED BY _

CANCELLED - Missouri Public Service Commission - 03/23/2025 - SM-2025-0080 - JS-2025-0125

Josiah Cox - President

Name of Officer Title

Original

Sheet No. 61

Name of Utility: Confluence Rivers Utility Operating Company, LLC

Service Area: Missouri Service Areas

> Rules Governing Rendering of Sewer Service

Reserved for Future Use

Indicates new rate or text

Indicates change

DATE OF ISSUE: November 10, 2023

Month Day Year DATE EFFECTIVE:

December 1, 2023 December 10, 2023

Month Day

FILED - Missouri Public Service Commission - 12/01/2023 - WR-2023-0006 - JS-2024-0066

ISSUED BY _

Josiah Cox - President Name of Officer Title 1630 Des Peres Road, Suite 140, St. Louis, MO 63131

Mailing Address

Name of Utility: Confluence Rivers Utility Operating Company, LLC

Service Area: Missouri Service Areas

Rules Governing Rendering of Sewer Service Reserved for Future Use

Indicates new rate or text

Indicates change

DATE OF ISSUE: November 10, 2023

Month Day Year DATE EFFECTIVE:

December 10, 2023 Month Day

ISSUED BY _ Josiah Cox - President


Name of Officer Title 1630 Des Peres Road, Suite 140, St. Louis, MO 63131 Mailing Address

December 1, 2023

FILED - Missouri Public Service Commission - 12/01/2023 - WR-2023-0006 - JS-2024-0066

Name of Utility: Confluence Rivers Utility Operating Company, LLC

Service Area: Missouri Service Areas



DATE OF ISSUE: November 10, 2023

Month Day Year

DATE EFFECTIVE:

December 1, 2023


December 10, 2023

Month Day Year

ISSUED BY Josiah Cox - President
Name of Officer Title

Name of Utility: Confluence Rivers Utility Operating Company, LLC

Service Area: Missouri Service Areas



DATE OF ISSUE: November 10, 2023

Month Day Year

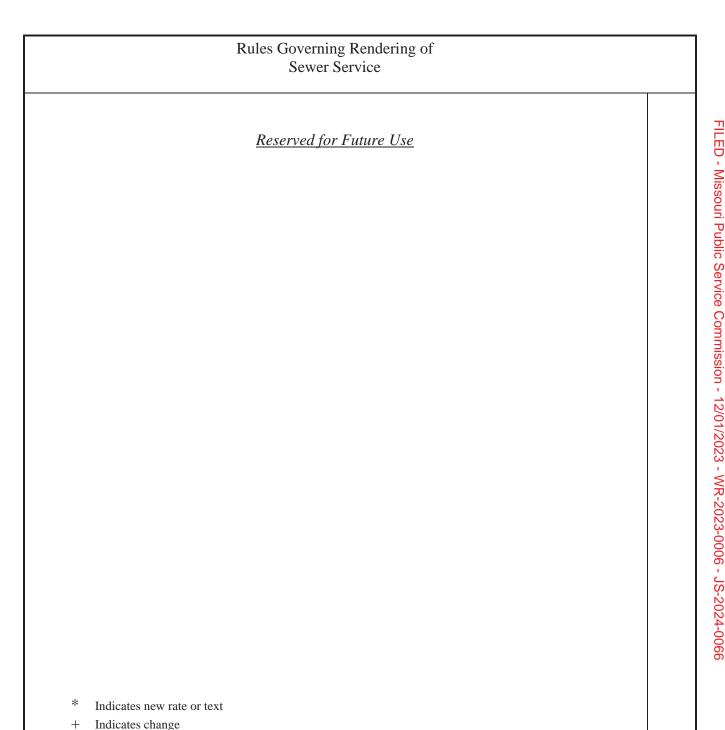
ember 10, 2023 th Day Year DATE EFFECTIVE: December 10, 2023 Month Day Year

December 1, 2023

ISSUED BY Josiah Cox - President
Name of Officer Title

Name of Utility: Confluence Rivers Utility Operating Company, LLC

Service Area: Missouri Service Areas



DATE OF ISSUE: November 10, 2023

Month Day Year

DATE EFFECTIVE:

December 1, 2023

December 10, 2023

Month Day Year

ISSUED BY Josiah Cox - President
Name of Officer Title

Name of Utility: Confluence Rivers Utility Operating Company, LLC

Service Area: Missouri Service Areas

Rules Governing Rendering of Sewer Service Reserved for Future Use Indicates new rate or text

DATE OF ISSUE: November 10, 2023

Month Day Year

Indicates change

DATE EFFECTIVE:

December 10, 2023 Month Day Year

December 1, 2023

FILED - Missouri Public Service Commission - 12/01/2023 - WR-2023-0006 - JS-2024-0066

ISSUED BY Josiah Cox - President
Name of Officer Title

Name of Utility: Confluence Rivers Utility Operating Company, LLC

Service Area: Missouri Service Areas

Rules Governing Rendering of Sewer Service Reserved for Future Use

DATE OF ISSUE: November 10, 2023

Month Day Year

Indicates change

Indicates new rate or text

DATE EFFECTIVE:

December 1, 2023

December 10, 2023

Month Day Year

FILED - Missouri Public Service Commission - 12/01/2023 - WR-2023-0006 - JS-2024-0066

ISSUED BY Josiah Cox - President
Name of Officer Title

Name of Utility: Confluence Rivers Utility Operating Company, LLC

Service Area: Missouri Service Areas

Rules Governing Rendering of Sewer Service Reserved for Future Use Indicates new rate or text

DATE OF ISSUE: November 10, 2023

Month Day Year

Indicates change

DATE EFFECTIVE:

December 10, 2023 Month Day Year

December 1, 2023

FILED - Missouri Public Service Commission - 12/01/2023 - WR-2023-0006 - JS-2024-0066

ISSUED BY Josiah Cox - President
Name of Officer Title

Sheet No. 64

Name of Utility: Confluence Rivers Utility Operating Company, LLC

Service Area: Missouri Service Areas

Rules Governing Rendering of Sewer Service	
Legal Description of Service Area – Quail Run Legal Description of Service Area – Village of Luray Legal Description of Service Area – Brussels Valley Estates Legal Description of Service Area – Johnson Bay Legal Description of Service Area – Mapaville Meadows Legal Description of Service Area – Country Life Acres Legal Description of Service Area – North Oak	
	Legal Description of Service Area – Quail Run Legal Description of Service Area –Village of Luray Legal Description of Service Area –Brussels Valley Estates Legal Description of Service Area –Johnson Bay Legal Description of Service Area –Mapaville Meadows Legal Description of Service Area –Country Life Acres

DATE OF ISSUE: May 30. 2024 Month Year

DATE EFFECTIVE:

June 30, 2024 Month Day

ISSUED BY

CANCELLED - Missouri Public Service Commission - 03/23/2025 - SM-2025-0080 - JS-2025-0125

Josiah Cox - President Name of Officer Title 1630 Des Peres Road, Suite 140, St. Louis, MO 63131

Indicates new rate or text

Indicates change

Name of Utility: Confluence Rivers Utility Operating Company, LLC

	Rules Governing Rendering of Sewer Service
112 113 114 115 116	Legal Description of Service Area – Quail Run Legal Description of Service Area –Village of Luray Legal Description of Service Area –Brussels Valley Estates Legal Description of Service Area –Johnson Bay Legal Description of Service Area –Mapaville Meadows Legal Description of Service Area – Country Life Agree
117 *117A	Legal Description of Service Area –Country Life Acres Legal Description of Service Area –North Oak
* Indicates new ra	
	IC OF ICAL

DATE OF ISSUE: February 28, 2024 Month Year

DATE EFFECTIVE:

March 29, 2024 Month Day

FILED - Missouri Public Service Commission - 03/29/2024 - SM-2024-0130 - JS-2024-0117

ISSUED BY Josiah Cox - President Name of Officer

Name of Utility: Confluence Rivers Utility Operating Company, LLC

ervice Area:	Missouri Service Areas
	Rules Governing Rendering of
	Sewer Service
112	Legal Description of Service Area – Quail Run
113	Legal Description of Service Area –Village of Luray
114	Legal Description of Service Area –Brussels Valley Estates
115	Legal Description of Service Area –Johnson Bay
116	Legal Description of Service Area – Mapaville Meadows
*117	Legal Description of Service Area –Country Life Acres
* Indicat	es new rate or text
	es change

DATE OF ISSUE: January 29, 2024 Month Day Year

DATE EFFECTIVE:

February 28, 2024 Month Day

FILED - Missouri Public Service Commission - 02/28/2024 - SA-2024-0129 - JS-2024-0106

ISSUED BY Josiah Cox - President Name of Officer Title

1st Revised

Sheet No. 64

Name of Utility:

Confluence Rivers Utility Operating Company, LLC

Service Area:

CANCELLED - Missouri Public Service Commission - 02/28/2024 - SA-2024-0129 - JS-2024-0106

Missouri Service Areas

Rules Governing Rendering of Sewer Service 112	Service Area:	Missouri Service Areas	
113 Legal Description of Service Area –Village of Luray *114 Legal Description of Service Area –Brussels Valley Estates *115 Legal Description of Service Area –Johnson Bay			
	113 *114 *115	Legal Description of Service Area – Quail Run Legal Description of Service Area –Village of Luray Legal Description of Service Area –Brussels Valley Estates Legal Description of Service Area –Johnson Bay	
* Indicates new rate or text	* Indicate	es new rate or text	

DATE OF ISSUE: January 5. Month Day Year DATE EFFECTIVE:

January 29, 2024 February 4. Month Day

ISSUED BY

Josiah Cox - President Name of Officer Title 1630 Des Peres Road, Suite 140, St. Louis, MO 63131

Original

Sheet No. 64

Name of Utility: Confluence Rivers Utility Operating Company, LLC

Service Area:

Missouri Service Areas

Service Area:	Missouri Service Areas		
Rules Governing Rendering of Sewer Service			
112 *113	Legal Description of Service Area – Quail Run Legal Description of Service Area –Village of Luray		
* Indicat	tes new rate or text		
	tes change		

DATE OF ISSUE: December 4, 2023

Month Day Year DATE EFFECTIVE:

Month Dav Year December 28, 2023

ISSUED BY

CANCELLED - Missouri Public Service Commission - 01/29/2024 - WA-2023-0450 - JS-2024-0099

Josiah Cox - President Name of Officer Title

1630 Des Peres Road, Suite 140, St. Louis, MO 63131

Mailing Address

Name of Utility: Confluence Rivers Utility Operating Company, LLC

Service Area: Missouri Service Areas

Rules Governing Rendering of Sewer Service

INDEX OF SERVICE AREA LEGAL DESCRIPTIONS (Continued)

112 Legal Description of Service Area – Quail Run

- Indicates new rate or text
- Indicates change

DATE OF ISSUE: November 10, 2023

Month Day Year DATE EFFECTIVE:

December 10, 2023 Year

ISSUED BY

Josiah Cox - President Name of Officer Title 1630 Des Peres Road, Suite 140, St. Louis, MO 63131 Mailing Address

FILED - Missouri Public Service Commission - 12/01/2023 - WR-2023-0006 - JS-2024-0066

December 1, 2023

Month Day

Name of Utility: Confluence Rivers Utility Operating Company, LLC

Service Area: Missouri Service Areas

Rules Governing Rendering of Sewer Service Reserved for Future Use Indicates new rate or text

DATE OF ISSUE: November 10, 2023

Indicates change

Month Day Year DATE EFFECTIVE:

December 1, 2023 December 10, 2023 Month Day

FILED - Missouri Public Service Commission - 12/01/2023 - WR-2023-0006 - JS-2024-0066

ISSUED BY _ Josiah Cox - President

Name of Officer Title

Name of Utility: Confluence Rivers Utility Operating Company, LLC

Service Area: Missouri Service Areas

Rules Governing Rendering of Sewer Service Reserved for Future Use Indicates new rate or text

DATE OF ISSUE: November 10, 2023

Indicates change

Month Day Year

DATE EFFECTIVE:

December 1, 2023

December 10, 2023

Month Day Year

FILED - Missouri Public Service Commission - 12/01/2023 - WR-2023-0006 - JS-2024-0066

ISSUED BY Josiah Cox - President
Name of Officer Title

Name of Utility: Confluence Rivers Utility Operating Company, LLC

Service Area: Missouri Service Areas

Rules Governing Rendering of Sewer Service Reserved for Future Use Indicates new rate or text

December 1, 2023

DATE OF ISSUE: November 10, 2023

Indicates change

Month Day Year DATE EFFECTIVE:

December 10, 2023 Month Day

ISSUED BY _

Josiah Cox - President

1630 Des Peres Road, Suite 140, St. Louis, MO 63131 Mailing Address

Name of Officer

Title

Name of Utility: Confluence Rivers Utility Operating Company, LLC

Service Area: Missouri Service Areas

Rules Governing Rendering of Sewer Service Reserved for Future Use Indicates new rate or text Indicates change

DATE OF ISSUE: November 10, 2023

Month Day Year

DATE EFFECTIVE:

December 1, 2023

December 10, 2023

Month Day Year

FILED - Missouri Public Service Commission - 12/01/2023 - WR-2023-0006 - JS-2024-0066

ISSUED BY Josiah Cox - President
Name of Officer Title

Name of Utility: Confluence Rivers Utility Operating Company, LLC

Service Area: Missouri Service Areas

Rules Governing Rendering of Sewer Service Reserved for Future Use Indicates new rate or text

DATE OF ISSUE: November 10, 2023

Indicates change

Month Day Year

DATE EFFECTIVE:

December 10, 2023 Month Day Year

December 1, 2023

FILED - Missouri Public Service Commission - 12/01/2023 - WR-2023-0006 - JS-2024-0066

ISSUED BY Jos

Josiah Cox - President
Name of Officer Title

Name of Utility: Confluence Rivers Utility Operating Company, LLC

Service Area: Missouri Service Areas

Rules Governing Rendering of Sewer Service Reserved for Future Use Indicates new rate or text

DATE OF ISSUE: November 10, 2023 Month Day Year

Indicates change

DATE EFFECTIVE:

December 10, 2023 Month Day

December 1, 2023

FILED - Missouri Public Service Commission - 12/01/2023 - WR-2023-0006 - JS-2024-0066

ISSUED BY _

Josiah Cox - President Name of Officer Title 1630 Des Peres Road, Suite 140, St. Louis, MO 63131

Mailing Address

Name of Utility: Confluence Rivers Utility Operating Company, LLC

Service Area: Missouri Service Areas

Rules Governing Rendering of Sewer Service Reserved for Future Use Indicates new rate or text

December 1, 2023

DATE OF ISSUE: November 10, 2023

Indicates change

Month Day Year

DATE EFFECTIVE:

December 10, 2023 Month Day Year FILED - Missouri Public Service Commission - 12/01/2023 - WR-2023-0006 - JS-2024-0066

ISSUED BY _

Josiah Cox - President
Name of Officer Title

Name of Utility: Confluence Rivers Utility Operating Company, LLC

Service Area: Missouri Service Areas

Rules Governing Rendering of Sewer Service

Schedule of Service Charges

Construction inspection charge per connection \$82.50

New connection, disconnect and reconnect charge Actual Cost

Late Fee \$5.00 or 3%

The late charge is calculated monthly with the greater amount above being added to the delinquent bill in accordance with Rule 10 G.

Returned Check Charge \$25.00

Turn-On/Turn-Off (Requested by the Customer)

8 am to 5 pm Monday through Friday (scheduled 24hrs in advance) \$27.50

Before 8 am and after 5 pm, Saturdays/Sundays, or \$164.00

scheduled less than 24 hours in advance

<u>Turn-On/Turn-Off Associated with Non-Payment</u> \$27.50 per trip

On-Site Collection Charge \$27.50

This charge will be added to the current bill if the Company personnel is on-site to disconnect the service when the Customer pays the bill. The disconnection fee may not be assessed if the service is not physically disconnected.

Service Calls for Damages caused by Customer Actual Cost

* Indicates new rate or text

+ Indicates change

ISSUED BY

December 1, 2023

FILED - Missouri Public Service Commission - 12/01/2023 - WR-2023-0006 - JS-2024-0066

DATE OF ISSUE: November 10, 2023 DATE EFFECTIVE: December 10, 2023

Month Day Year Month Day Year

Josiah Cox - President1630 Des Peres Road, Suite 140, St. Louis, MO 63131Name of OfficerTitleMailing Address

Name of Utility: Confluence Rivers Utility Operating Company, LLC

Service Area: Missouri Service Areas

Rules Governing Rendering of Sewer Service Reserved for Future Use Indicates new rate or text Indicates change

DATE OF ISSUE: November 10, 2023

Month Day Year

DATE EFFECTIVE:

December 10, 2023 Month Day Year

December 1, 2023

FILED - Missouri Public Service Commission - 12/01/2023 - WR-2023-0006 - JS-2024-0066

ISSUED BY Josiah Cox - President
Name of Officer Title

Name of Utility: Confluence Rivers Utility Operating Company, LLC

Service Area: Missouri Service Areas

Rules Governing Rendering of Sewer Service Reserved for Future Use Indicates new rate or text Indicates change

DATE OF ISSUE: November 10, 2023

Month Day Year

DATE EFFECTIVE:

December 1, 2023

December 10, 2023

Month Day Year

FILED - Missouri Public Service Commission - 12/01/2023 - WR-2023-0006 - JS-2024-0066

ISSUED BY __J

Josiah Cox - President
Name of Officer Title